

# Standing Group of Experts on Rabies in Europe

under the GF-TADs umbrella

1st meeting (SGE RAB1) Brussels, 13 February 2019

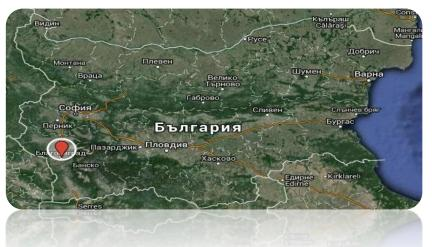
### **Report by Bulgaria**

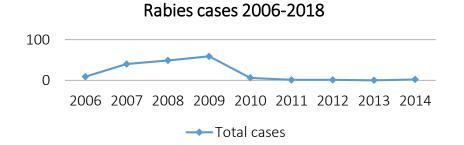
Dr. Ivanka Kuzmanova

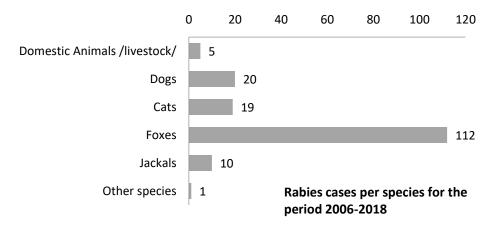
#### **Epidemiological situation**

#### NO RABIES CASES REGISTRATED IN 2018

- Total number of cases for the last 10 years 167
- Last rabies case reported in June 2014 - 2 rabies cases in foxes registered in Blagoevgrad region, close to the border with FYROM







#### Rabies monitoring / surveillance since 2016

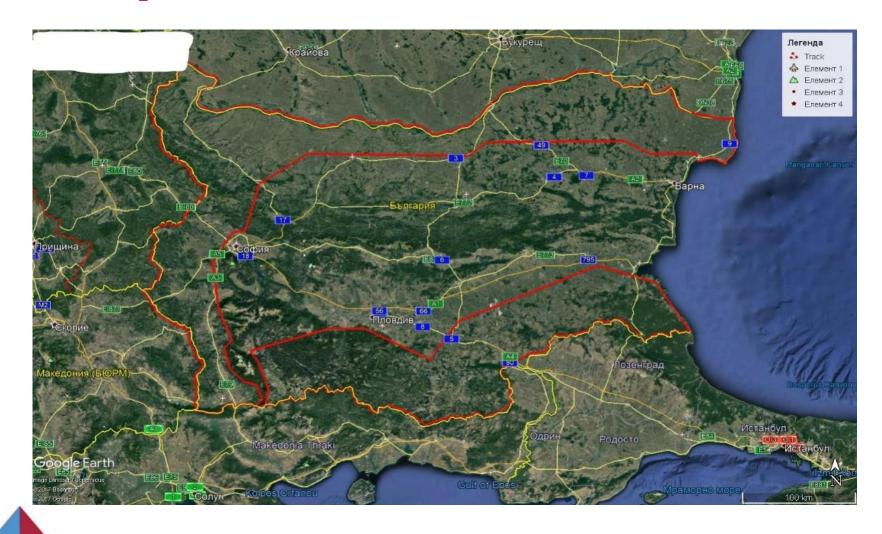
	2016	2017	2018	2019
Total number of FATS <sup>(1)</sup> performed on indicator animals <sup>(2)</sup>	71	63	116	
Species	25 foxes, 26 jackals, 1 marten, 1 badger, 9 dogs, 5 cats, 2 goats, 2 cattle	3 foxes, 5 jackals, 3 wolfs, 1 marten, 36 dogs, 7 cats, 1 bat, 1 red deer, 2 sheeps, 2 goats, 2 cattle	50 foxes, 28 jackals, 6 wolfs, 1 marten, 1 otter, 2 badgers, 22 dogs, 4 cats, 1 bat, 1 cattle	
Total number of biomarker tests and ELISA tests performed in hunted animals	761 ELISA tests 1131 biomarker tests	317 ELISA tests 1786 biomarker tests	367 ELISA tests 477 biomarker tests	

- (1) FATS = fluorescent antibody test;
- (2) Indicator animals = animals that show clinical signs or abnormal behaviour suggestive of rabies, animals found dead, road kills and animals involved in human exposure

#### Rabies oral vaccination campaigns since 2016

	2016	2017	2018
Spring campaign	Dates: 15.03 – 28.03 Parts of country included 16 regions of Bulgaria and area vaccinated: 52044 km² by aerial distribution and 4300 km² manual distribution	Dates: 18.04 – 03.05 Parts of country included 16 regions of Bulgaria and area vaccinated: 50286 km² by aerial distribution and 4300 km²manual distribution	Dates: 15.06 – 30.06 Parts of country included 22 regions of Bulgaria and area vaccinated: 57050 km² by aerial distribution and 4300 km² manual distribution
Fall campaign	Dates: 19.10 – 14.11 Parts of country included 16 regions of Bulgaria and area vaccinated: 50612 km² by aerial distribution and 4300 km² manual distribution	Dates: 28.10 – 07.12 Parts of country included 16 regions of Bulgaria and area vaccinated: 52508 km² by aerial distribution and 4300 km²manual distribution	Dates: 05.11 – 06.12 Parts of country included 16 region of Bulgaria and area vaccinated: 57000 km² by aerial distribution and 4300km² manual distribution
Oral vaccin used (Raboral, Rabigen, Fuchsoral, Lysvulpen, or Other – please detail)	Vaccine:  Bait density (baits/km²): 20/km²	Vaccine: Lysvulpen  Bait density (baits/km²): 20/km²	Vaccine: Lysvulpen  Bait density (baits/km²): 25/km²

#### Map of Vaccination areas 2018 - 2020



Specific Plans for 2019

Specific Plans for 2019					
	Spring campaign	Fall campaign			
Dates At national level And specifically at - border with Turky and Greece - border with Serbia and FYROM - Border with Romania	No fixed date, it is planned for the end of March	No fixed date, it is planned for the beginning of October			
Covered territory	50 km of vaccine zone along the north, west and south land borders of the country and in a 20 km western zone along the Danube - Part of country included 22 regions and area vaccinated 57019 km <sup>2</sup>	50 km of vaccine zone along the north, west and south land borders of the country and in a 20 km western zone along the Danube - Part of country included 22 regions and area vaccinated 57019 km <sup>2</sup>			
Oral vaccine used	Lysvulpen	Lysvulpen			

Specific Plans for 2020

	Spring campaign	Fall campaign
Dates At national level And specifically at - border with Turky and Greece - border with Serbia and FYROM - border with Romania	No fixed date, it is planned for the end of March	No fixed date, it is planned for the beginning of October
Covered territory	50 km of vaccine zone along the north, west and south land borders of the country and in a 20 km western zone along the Danube - Part of country included 22 regions and area vaccinated 57019 km <sup>2</sup>	50 km of vaccine zone along the north, west and south land borders of the country and in a 20 km western zone along the Danube - Part of country included 22 regions and area vaccinated 57019 km <sup>2</sup>

## **THANK YOU**

